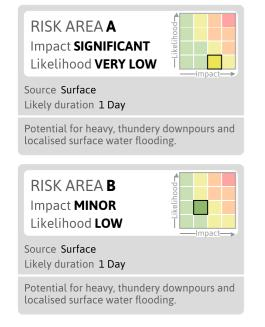
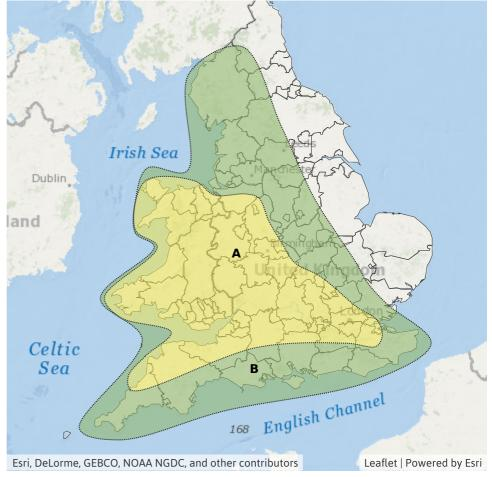


Significant surface water flooding impacts are possible but not expected in parts of England and Wales today. The overall flood risk is LOW.

Specific Areas of Concern Map 1 - Monday 12 May 2025





Flood Guidance Statement

10:30hrs Monday 12 May 2025







Assessment of flood risk



Surface water

The surface water flood risk is LOW on Monday.

Localised significant surface water flooding impacts are possible but not expected in parts of England and Wales today (Monday). Localised minor surface water flooding impacts are also possible more widely. See Specific Areas of Concern Map.

Localised minor surface water flooding impacts are possible but not expected on Tuesday across the South of England and South Wales.

Impacts could include localised flooding from urban and fast responding smaller watercourses/catchments, drains, channels and flooding from overland flow.



Rivers

The river flood risk is VERY LOW for the next five days.



Coastal/Tidal

The coastal/tidal flood risk is VERY LOW for the next five days.



Groundwater

The groundwater flood risk is VERY LOW for the next five days.

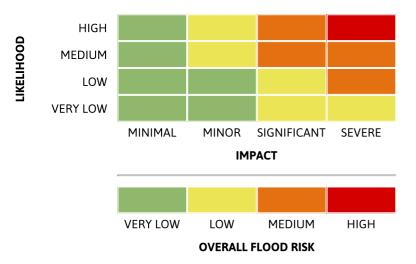
Flood Guidance Statement

10:30hrs Monday 12 May 2025





Flood risk matrix



Summary of potential impacts

MINIMAL

Isolated and minor flooding of low-lying land and roads Isolated spray/wave on coastal promenades
Little or no disruption to travel, but wet road surfaces

MINOR

Localised flooding of land and roads Flooding affecting individual properties Disruption to travel and key sites in flood plans

SIGNIFICANT

Flooding affecting parts of communities Possible danger to life and damage to buildings/structures Disruption to travel and key sites in flood plans

SEVERE

Danger to life, severe disruption to travel Widespread flooding affecting whole communities Widespread disruption or loss of infrastructure Large scale evacuation of properties possible

Next statement due 10:30hrs Tuesday 13 May 2025 (all times are local)

Contact details Flood Forecasting Centre Duty Hydrometeorologist - 0330 135 4400

More information https://www.gov.uk/government/organisations/flood-forecasting-centre