
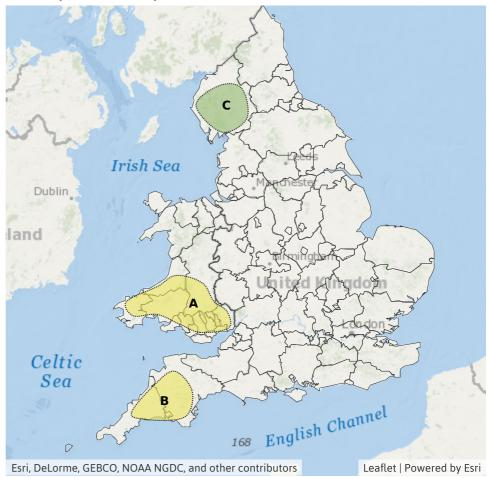


Significant inland flooding impacts are possible in parts of South Wales, while minor surface water impacts are probable in the South West of England on Sunday. The overall flood risk for England and Wales for the next five days is LOW.

Specific Areas of Concern Map 1 - Sunday 23 February 2025





Flood Guidance Statement

10:30hrs Friday 21 February 2025







Assessment of flood risk



Surface water

The surface water flood risk is LOW on Sunday.

Significant surface water flooding impacts are possible in parts of South Wales on Sunday, with minor impacts also probable in the South West of England and possible in the North West of England due to heavy and persistent rain. See Specific Areas of Concern Map.

More widely, minor surface water flooding impacts are possible but not expected across England and Wales on Sunday.

Impacts could include localised flooding from urban and fast responding smaller watercourses/catchments, drains, channels and flooding from overland flow.



Rivers

The river flood risk is LOW on Sunday.

Significant river flooding impacts are possible in parts of South Wales on Sunday.

Minor river flooding impacts are also possible in parts of the North West of England, and possible but not expected more widely across England and Wales, due to heavy and persistent rain on Sunday. See Specific Areas of Concern Map.



Groundwater

The groundwater flood risk is VERY LOW for the next five days.



Coastal/Tidal

The coastal/tidal flood risk is VERY LOW for the next five days.

Flood Guidance Statement

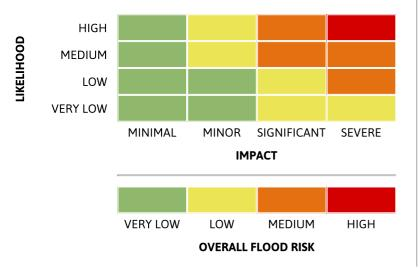
10:30hrs Friday 21 February 2025







Flood risk matrix



Summary of potential impacts

MINIMAL

Isolated and minor flooding of low-lying land and roads Isolated spray/wave on coastal promenades
Little or no disruption to travel, but wet road surfaces

MINOR

Localised flooding of land and roads Flooding affecting individual properties Disruption to travel and key sites in flood plans

SIGNIFICANT

Flooding affecting parts of communities
Possible danger to life and damage to buildings/structures
Disruption to travel and key sites in flood plans

SEVERE

Danger to life, severe disruption to travel Widespread flooding affecting whole communities Widespread disruption or loss of infrastructure Large scale evacuation of properties possible

Next statement due 10:30hrs Saturday 22 February 2025 (all times are local)

Contact details Flood Forecasting Centre Duty Hydrometeorologist - 0330 135 4400

More information https://www.gov.uk/government/organisations/flood-forecasting-centre