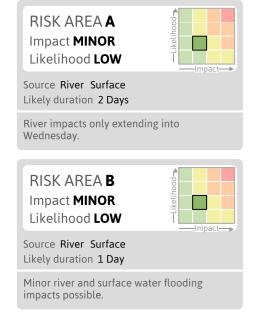
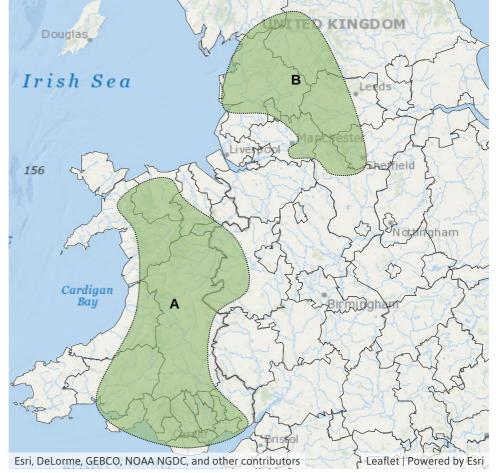


Minor river and surface water flooding impacts are possible on Tuesday in parts of Wales, the West Midlands and the North of England, with river flooding impacts extending into Wednesday in places. The overall flood risk is VERY LOW.

# Specific Areas of Concern Map 1 - Tuesday 6 and Wednesday 7 February 2024.





A working partnership between

# Flood Guidance Statement

10:30hrs Sunday 04 February 2024







### Assessment of flood risk



The river flood risk is VERY LOW for the next five days.

Minor river flooding impacts are possible on Tuesday and Wednesday (see Specific Areas of Concern Map 1), and possible but not expected more widely across parts of Wales, the West Midlands, the Southwest and the North of England. This is due to widespread heavy rainfall.

Minor river flooding impacts are also possible but not expected on Thursday across much of England and Wales. This is again due to the potential for some widespread heavy rainfall.



### Surface water

The surface water flood risk is VERY LOW for the next five days.

Minor surface water flooding impacts are possible on Tuesday (see Specific Areas of Concern Map 1), and possible but not expected more widely across parts of Wales, the West Midlands, the Southwest and the North of England. This is due to widespread heavy rainfall.

Minor surface water flooding impacts are also possible but not expected on Thursday across much of England and Wales. This is again due to the potential for some widespread heavy rainfall.

Impacts could include localised flooding from urban and fast responding smaller watercourses/catchments, drains, channels and flooding from overland flow.



### Groundwater

The groundwater flood risk is VERY LOW for the next five days.



## Coastal/Tidal

The coastal/tidal flood risk is VERY LOW for the next five days.

# Flood Guidance Statement

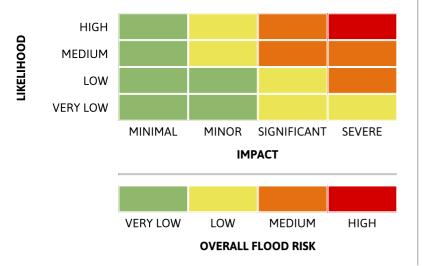
10:30hrs Sunday 04 February 2024







# Flood risk matrix



### **Summary of potential impacts**

#### MINIMAL

Isolated and minor flooding of low-lying land and roads Isolated spray/wave on coastal promenades
Little or no disruption to travel, but wet road surfaces

#### **MINOR**

Localised flooding of land and roads Flooding affecting individual properties Disruption to travel and key sites in flood plans

#### **SIGNIFICANT**

Flooding affecting parts of communities
Possible danger to life and damage to buildings/structures
Disruption to travel and key sites in flood plans

#### **SEVERE**

Danger to life, severe disruption to travel Widespread flooding affecting whole communities Widespread disruption or loss of infrastructure Large scale evacuation of properties possible

Next statement due 10:30hrs Monday 05 February 2024 (all times are local)

Contact details Flood Forecasting Centre Duty Hydrometeorologist - 0330 135 4400

More information https://www.gov.uk/government/organisations/flood-forecasting-centre