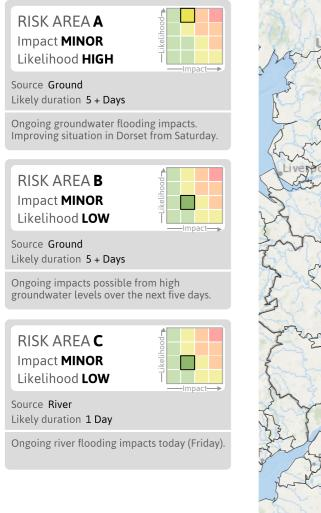
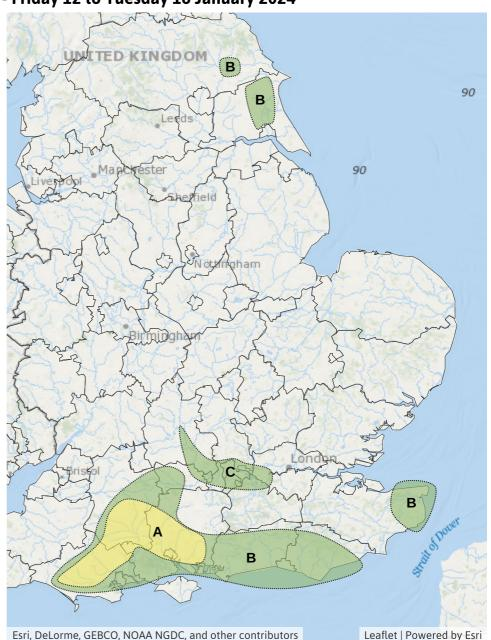


Minor groundwater flooding impacts are expected across parts of the South of England over the next five days. Ongoing minor river flooding impacts are also possible along the lower River Thames today (Friday). The overall flood risk is LOW.

Specific Areas of Concern Map 1 - Friday 12 to Tuesday 16 January 2024





© Crown, Met Office and Environment Agency 2024 This guidance is produced to support decision making by Category 1 and 2 emergency responders.



Assessment of flood risk



Groundwater

The groundwater flood risk is LOW for the next five days.

Minor groundwater flooding impacts are expected across parts of Dorset, Wiltshire and Hampshire, and are possible more widely across parts of the South of England and Yorkshire and the Humber throughout the next five days.

See Specific Areas of Concern Map.



The river flood risk is VERY LOW for the next five days.

Minor river flooding impacts are possible today (Friday) along parts of the River Thames.

See Specific Areas of Concern Map.



Coastal/Tidal

The coastal/tidal flood risk is VERY LOW for the next five days.

Minimal coastal flooding impacts are expected along parts of the South Humber and East Anglian coast on Sunday and Monday due to storm surge and large waves. Impacts may include isolated spray on low-lying roads and coastal promenades.



Surface water

The surface water flood risk is VERY LOW for the next five days.

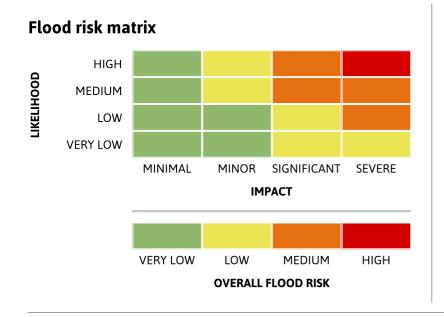
Flood Guidance Statement

10:30hrs Friday 12 January 2024



A working partnership between

Agency



Summary of potential impacts

MINIMAL

Isolated and minor flooding of low-lying land and roads Isolated spray/wave on coastal promenades Little or no disruption to travel, but wet road surfaces

MINOR

Localised flooding of land and roads Flooding affecting individual properties Disruption to travel and key sites in flood plans

SIGNIFICANT

Flooding affecting parts of communities Possible danger to life and damage to buildings/structures Disruption to travel and key sites in flood plans

SEVERE

Danger to life, severe disruption to travel Widespread flooding affecting whole communities Widespread disruption or loss of infrastructure Large scale evacuation of properties possible

Next statement due 10:30hrs Saturday 13 January 2024 (all times are local)

Contact details Flood Forecasting Centre Duty Hydrometeorologist - 0330 135 4400

More information https://www.gov.uk/government/organisations/flood-forecasting-centre